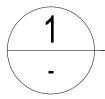
POINT	EASTING	NORTHING	I.L (meter)	C.L(meter)	MAIN HOI SIZE (cm
MH1	239551.772	2704314.946	-1.72	-0.07	90x90
MH2	239541.9563	2704316.866	-1.20	0.11	90x90
MH3	239542.2535	2704318.388	-1.18	0.07	90x90
	239542.594		-1.16		
MH4		2704320.227		0.07	90x90
MH5	239544.616	2704331.145	-1.01	0.11	90x90
MH6	239518.642	2704335.736	-0.74	0.17	90x90
MH7	239516.901	2704336.044	-0.72	0.17	90x90
MH8	239547.774	2704333.33	-1.51	0.13	90x90
MH8A	239549.1652	2704341.288	-0.57	0.32	60x60
MH8B	239557.6907	2704339.535	-0.48	0.32	60x60
MH8C	239563.3253	2704338.376	-0.42	0.32	60x60
MH9	239525.571	2704337.213	-1.40	0.13	90x90
MH10	239526.286	2704341.981	-1.25	0.27	75x75
MH11	239528.062	2704352.865	-1.00	0.29	60x60
MH12	239528.816	2704357.806	-0.90	0.40	65x65
MH13	239529.786	2704363.472	-0.84	0.30	65x65
VH14	239478.6844	2704322.095	-1.57	-0.07	90x90
VH14A	239484.836	2704332.679	-1.45	0.10	90x90
MH15	239488.863	2704334.272	-0.68	0.10	70x70
VH16	239489.544	2704340.495	-0.86	0.11	70x70
VH17	239491.659	2704340.692	-0.80	0.12	90x90
VH18	239494.907	2704340.103	-0.73	0.12	90x90
VH19	239489.154	2704341.823	-1.34	0.11	90x90
VH20	239490.853	2704352.774	-1.19	0.09	70x70
MH21	239488.868	2704359.325	-1.11	0.07	60x60
MH22	239492.298	2704385.649	-0.82	0.01	65x65
MH23	239477.0245	2704361.387	-0.65	0.08	60x60
VH24	239496.6227	2704413.465	-0.54	0.22	65x65
MH25	239500.3755	2704423.808	-0.20	0.40	60x60
VH26	239494.2639	2704424.877	-0.14	0.35	60x60
VH27	239488.2557	2704425.931	-0.09	0.35	60x60
		NAME OF TRANSPORTATION AND			
VH28	239479.8827	2704427.395	-0.01	0.35	60x60
VH29	239506.3158	2704424.423	0.18	0.70	60x60
VH30	239512.2269	2704423.394	0.24	0.70	60x60
MH31	239522.5714	2704421.594	0.35	0.85	60x60
MH32	239521.4293	2704413.513	-0.15	0.40	60x60
MH33	239509.8084	2704410.917	-0.23	0.35	60x60
VH34	239505.4732	2704411.672	-0.27	0.35	60x60
MH35	239503.3371	2704398.29	-0.37	0.25	60x60
MH36	239501.6151	2704388.44	-0.47	0.20	60x60
MH37	239507.3043	2704385.978	-0.40	0.25	60x60
MH38	239579.3682	2704349.808	-0.03	0.16	60x60
MH39	239578.6226	2704345.543	-0.35	0.16	60x60
MH39A	239576.8824	2704335.587	-0.38	0.30	60x60
MH-J1	239622.7305	2704368.323	-0.30	0.00	60x60
MH-J1A	239633.7072	2704366.365	-0.40	0.00	60x60
MH-J2	239619.8765	2704358.572	-0.20	0.00	60x60
MH-J3	239619.0874	2704354.142	-0.24	0.00	60x60
MH-J4	239616.3196	2704338.632	-0.40	0.00	60x60
MH-J5	239616.1092	2704337.451	-0.42	0.02	60x60
VH-J6	239615.1169	2704328.998	-0.49	0.01	60x60
VIH-J0 VIH-J7	239624.8972	2704326.441	-0.57	0.01	60x60
		2704326.441			
MH-J8	239652.7328		-0.60	0.00	60x60
MH-J9	239650.961	2704354.312	-0.70	0.00	
VH-J10	239650.6101	2704352.342	-0.72	0.02	60x60
VH-J10A	239649.0484	2704343.585	-0.81	0.01	60x60
MH-J11	239645.242	2704322.203	-0.70	0.03	60x60
MH-J12	239643.9356	2704314.869	-0.45	0.08	60x60
MH-J13	239643.5586	2704312.752	-0.43	0.08	60x60
VIH-J13 VIH-J14	239642.9975	2704312.732	-0.43	0.08	60x60
			0.40	0.10	55,00
TELE MH1	239523.8469	2704421.371			
TELE MH2	239523.2684	2704413.09			
TELE MH3	239532.9139	2704411.412			
 Contracting the providence of the p	Responses and the second residue to the second residue to the				
TELE MH4	239538.8252	2704410.384			
TELE MH5	239523.8359	2704336.593			
WATER MH 1	239595.1825	2704312.107			
WATER MH 2	239598.0375	2704311.598			
WATER MH 3	239602.1723	2704310.86			
WATER MH 4	239631.2175	2704305.689			
FH-MH	239637.3686	2704304.582			
WATER MH 5	239647.0164	2704302.861			
MH-SEWER 1	239506.019	2704314.292			
MH-SEWER 2	239508.785	2704313.81			



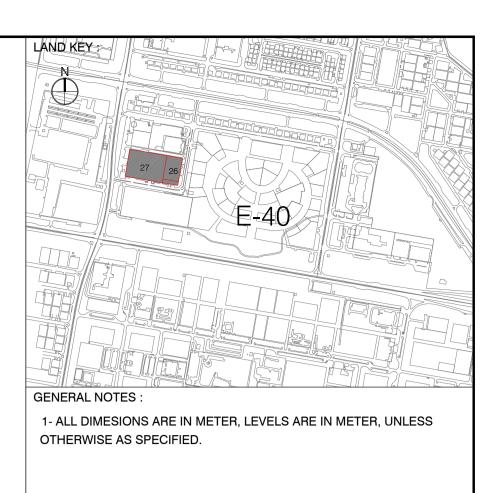
This network layout plan is an INCOMPLETE drawing. Other networks exist on site. This layout is only indicative, existing networks should be identified during demolition.



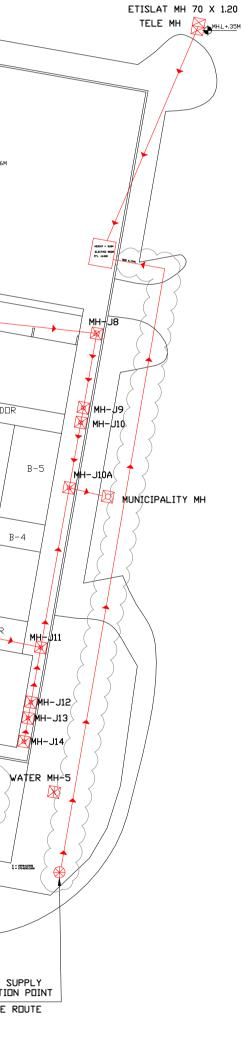
SITE SERVICES LAYOUT PLAN

Scale 1:400





LEGEND		
\bigotimes	ELECTRICAL SUPLY	
\boxtimes	WATER SUPLY MAN HOLE	
\bigcirc	MUNICIPALITY MAN HOLE	
	FIRE HYDRANT	
	TELEPHONE MAN HOLE	
	DRAINAGE MAN HOLE	
	TELEPHONE MAN HOLE	





Lycée Louis Massignon

PROJECT NAME

SITE SURVEY

ZONE :							
ABU DHABI ISLAND							
SECTOR NO :	PLOT NO :						
E40	26 & 27						
PROJECT DESCRIPTION :							
SITE SURVEY ON SECTOR NO :E40, PLOT NO 26 & 27 ABU DHABI ISLAND, UAE							
DRAWING TITLE :							
SITE SERVICES NETWORK LAYOUT PLAN							
DRAWING NO :	REVISION NO:	SCALE :					
A04	0	1:500 @ A1					
SUBMISSION DATE :	PROJECT ID :						
25-01-2015	750						
OFFICE USE ONLY :							